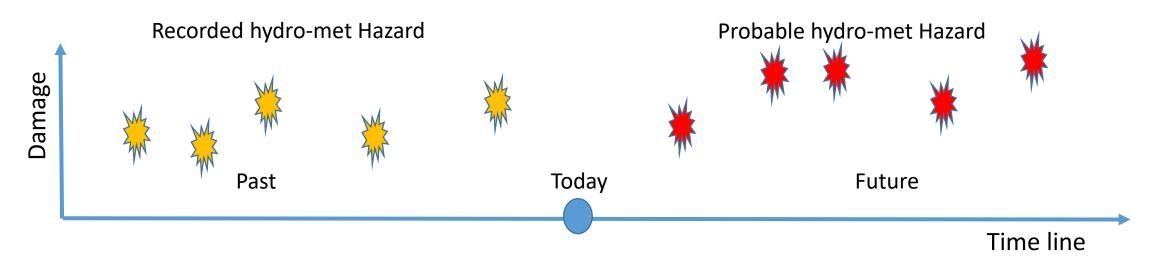
Conceptual advances in Risks and hydro-meteorological hazards analysis applied to environmental planning : pilot case flood in Japan

> Dr. Hitoshi BABA Ph.D. Environment and Resource Engineering Senior Advisor, Japan International Cooperation Agency email: Baba.Hitoshi@jica.go.jp

Which are you going to analyze, the Past or the Future?

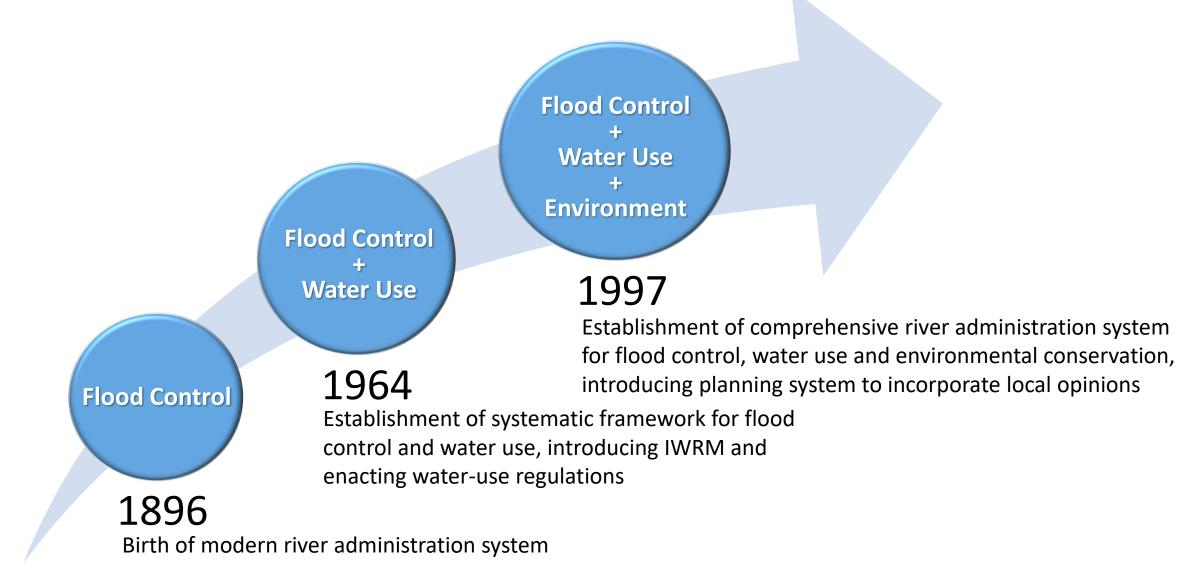
- Understanding "Risk" is the first step in environmental planning
- We need to analyze "Risk" which is defined as "The potential disaster losses, in lives, health status, livelihoods, assets and services, which could occur to a particular community or a society <u>over some specified future time period</u>." (UNISDR)



Flood Risk Assessment, process in Japan

- 1. Definition of the River Law and relating guidelines
- 2. Processes of planning of flood risk management
 - 1) Scoping of flood probable areas to assess,
 - 2) setting of some scenarios of flood occurrence,
 - 3) flood hazard assessment through hydrological and hydraulic calculations,
 - 4) vulnerability assessment of the affected area, and
 - 5) comprehensive flood risk and impact assessment.
- 3. Typical case study in Yodo River Basin for example

The River Law of Japan, origin and amendments



The River Improvement Plan is devided into two parts by the River Law.

"Fundamental river management policy" includes basic policy, unregulated peak discharge, design flood discharge, etc.

"River Improvement Plan" consists of river improving projects, details of river maintenance, etc.

The planning system includes procedures for incorporating local opinions



La política fundamental de gestión de los ríos

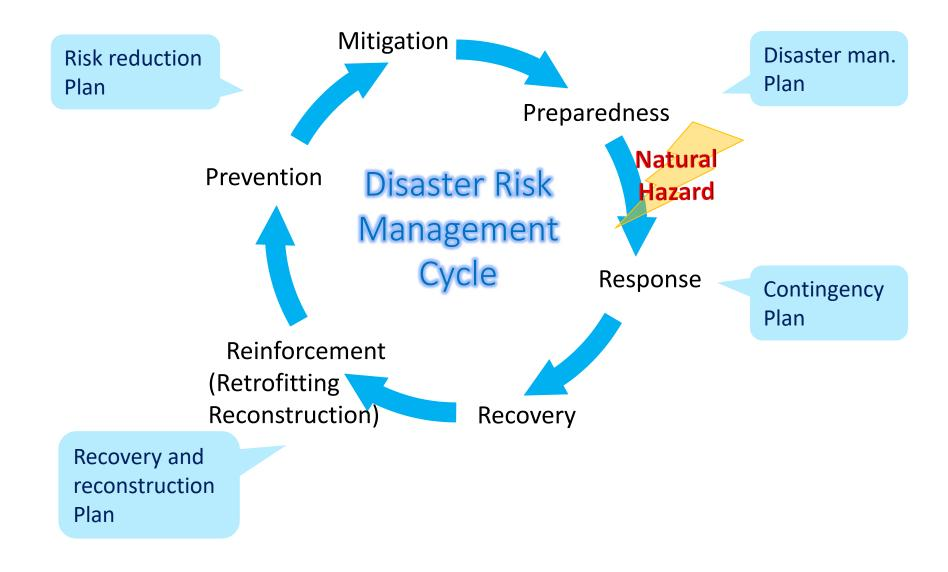
1. Política básica sobre la protección y uso integral de los ríos

- prevenir la ocurrencia de daños debidos a inundaciones, mareas altas, etc.
- utilizar ríos correctamente y mantener las funciones normales de las aguas del río
- mantener y conservar el medio ambiente fluvial
- 2. Ítems que deberían ser las bases de la gestión de los ríos
- Nivel planificado de creciente y distribución de las infraestructuras de ajuste de inundación y del cauce
- Caudal planificado de creciente en puntos importantes
- Caudal necesario para mantener las funciones normales de las aguas del río en puntos importantes
- El ancho del cauce en puntos importantes que tinene que ver con el nivel planificado de creciente y la sección planificada transversal

Plan de ordenación de ríos

- 1. Objetivo de gestión de los ríos
- 2. Ítems relacionados a la implementación de la ordenación
- •Objetivos, tipos y lugares de obras de los ríos
- Funciones de la infraestructura de administración de los ríos creada en la obra
- Objetivos, tipos y lugares del mantenimiento de los ríos

Planned management of disaster risks



Damage potential and impact assessment

Magnitude of hazard	Damage potential and impact
Extreme (rare prob.)	Severe damage, need comprehensive works
Large (low prob.)	Heavy damage, must be controlled
Medium (mid prob.)	Damage on livelihood, no casualty
Small (high prob.)	Little damage, avoidable

Impact assessment based on wide range of hazard projections

	Coping Strategy to make Adaptive Planning	Main selection	
	More emphasis on response side	Early Warning Evacuation	
	Combination of designed prevention and response	Mitigation Reconstruction	
	Preventive strategy with some response measures	Prevention Mitigation	
	Prevention by structure on site	Structural prevention	

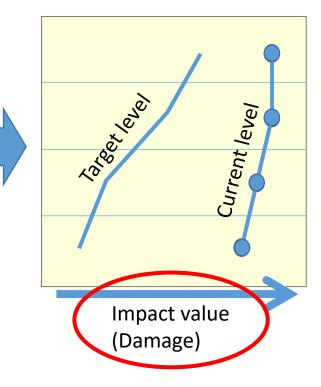
adaptive planning under multiple scenarios in local conditions

Damage potential and impact assessment

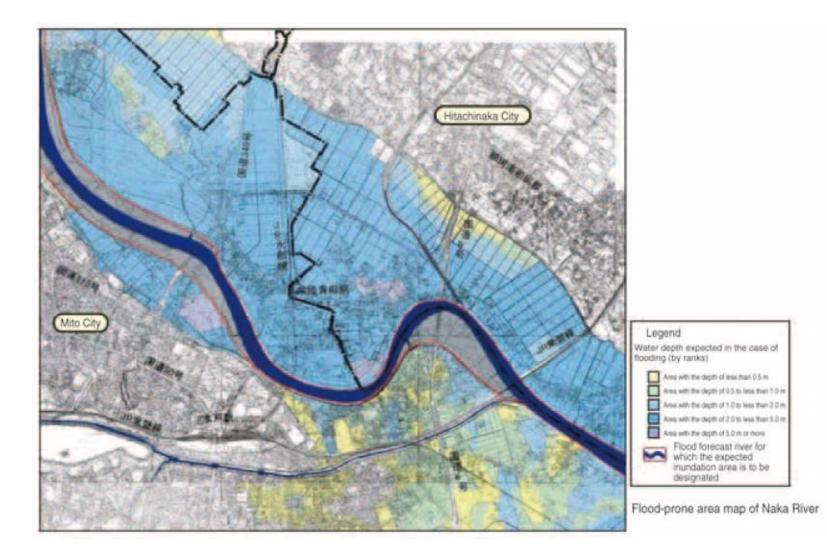
Magnitude of hazard	Damage potential and impact	Probability per year		
Extreme	Severe damage, need comprehensive works	× 0.1%		
Large	Heavy damage, must be controlled	× 1%		
Medium	Damage on livelihood, no casualty	× 10%		
Small	Little damage, avoidable	× 100%		

Impact assessment based on wide range of hazard projections

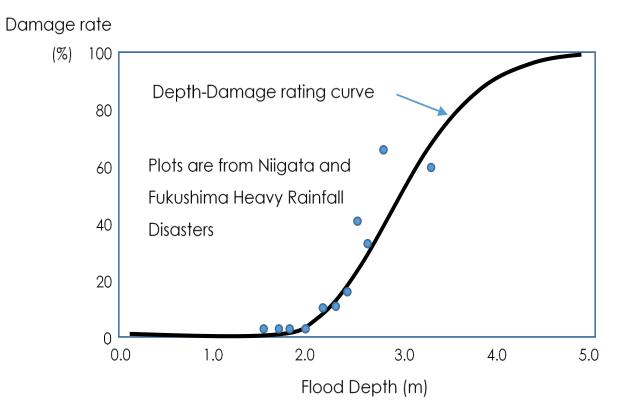




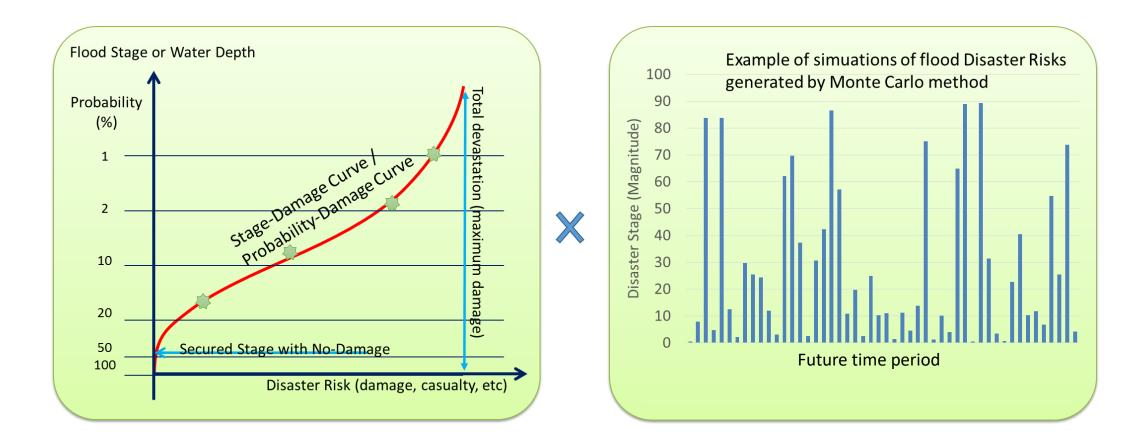
Example of simulated Flood-Depth map



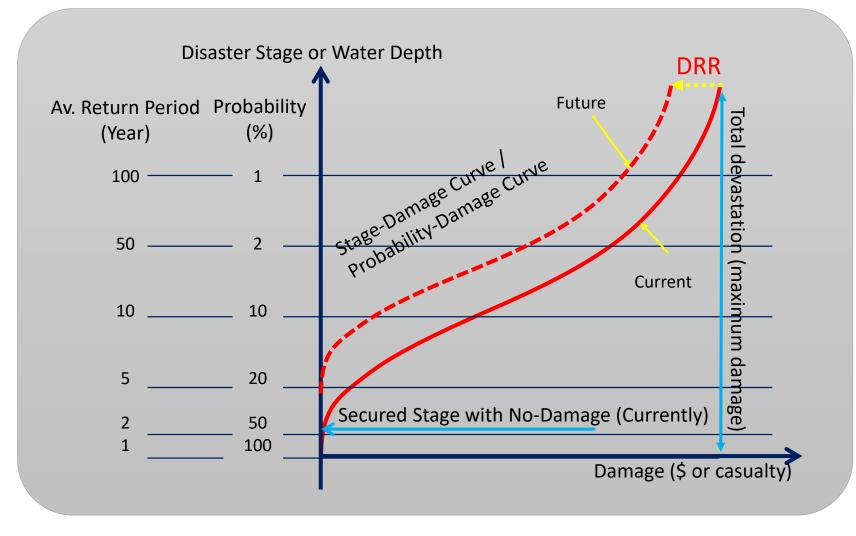
Example of Depth-Damage rating curve



Accumulation of Disaster Risks



Stage-Damage Curve with probability



Typical case study in Yodo River Basin for example

Prob.	Aver. exceet	Damag Curren		Damage Reduced	Damage Reduced	Weigh [.]	tDRR total
1/10	0.1000	841,096	4,024	837,072	1,094,190	0.0500	54,709
1⁄20	0.0500	1,367,909	16,602	1,351,307			
1/30	0.0333	1,710,738	33,966	1,676,772	1,514,040		25,234
1⁄50	0.0200	3,397,779	720,594	2,677,185	2,176,979	0.0133	29,026
1/80	0.0125	4,330,017	2,917,453		2.044.875	0.0075	15,337
					1.403.546	0.0025	3,509
1/100	0.0100	4,603,027	3,208,499	1,394,528			
1/150	0.0067	5,376,242	3,556,772	1,819,470	1,580,217	0.0033	5,267

Average Annual Reduced Damage = 133,082 million Yen/year

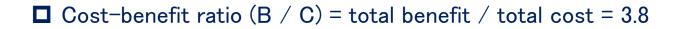


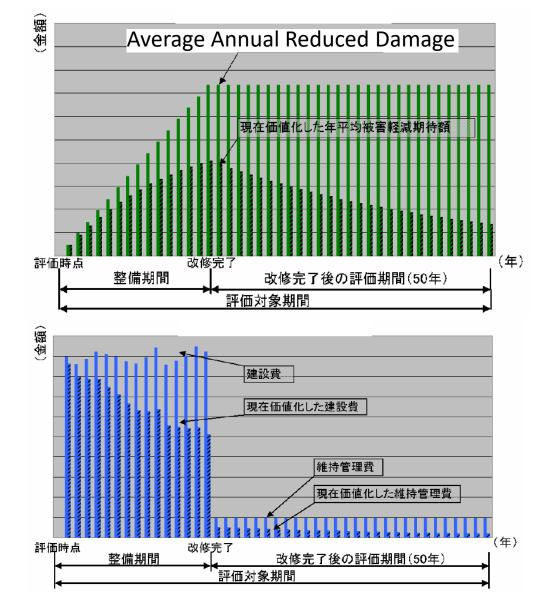
Typical case study in Yodo River Basin for example

■ The annual average damage reduction expected amount calculated for each development stage to present value by using a discount rate of 4%, with accumulated in the evaluation period (evaluation period after the maintenance period + repair completion (50 years)), also residual value addition to calculating the total benefit:

□ Total benefit: about 1 trillion 420 billion yen

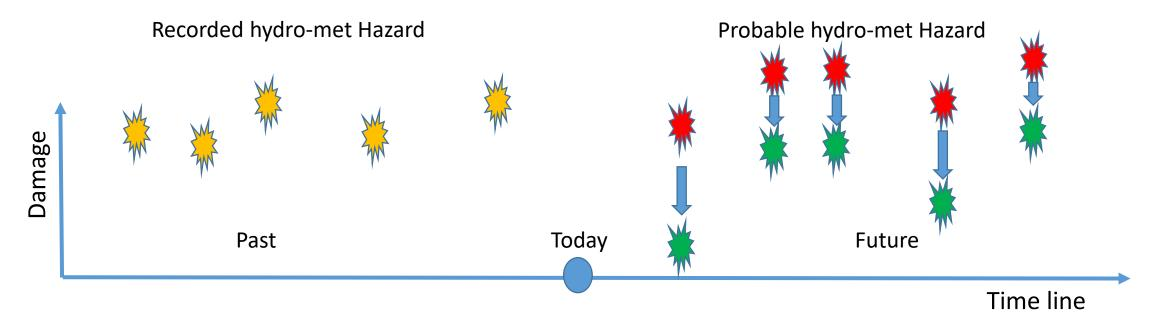
In Yodogawa and each tributary (excluding the Inagawa), accumulating the maintenance costs of maintenance cost and maintenance completed after 50 years in the case of performing the business of flood control purposes that you are to be carried out in the river improvement plan draft did on the present value of , and calculate the total cost:
Total cost: about 370 billion yen





You need to analyze the future cost of disaster (probable damage) and the benefit of environmental improvement (DRR investment)

- Assessing "Risk" for the environmental planning
- Evaluating the benefit that indicate reduced risk by improvement investment



Basic Concept of CCA in Japan

National Plan for Adaptation to the Impacts of Climate Change, Cabinet Decision on 27 November 2015

Vision of society

By promoting adaptation measures to climate change impacts, to build a secure, safe and <u>sustainable society</u> that is able to <u>minimizing and avoiding damage</u> for life of citizens, properties, economics, and natural environment due to its impacts, and to be <u>resilient against damage</u>.

Period

Considered with <u>long-term perspective</u> till the end of 21st century, showing the <u>basic direction</u> in about coming 10 years.

Basic strategy

1. Mainstreaming adaptation into government policy

2. Enhancement of scientific findings

3. Promotion of understanding and cooperation through sharing and providing information about climate-related risks

4. Promotion of adaptation in region

5. Promotion of international cooperation and contribution

Basic approach

Adaptation will be promoted by using an <u>adaptive approach</u> that involves a <u>repeated cycle</u> of conducting ongoing observation, monitoring, and projection of climate change and its impacts, implementing regular assessments of impacts, considering and implementing adaptation measures, monitoring the state of progress, and making revisions as required.

An assessment of climate change impacts is to be implemented and formulated approximately every five years, and the Plan is to be revised as required.

Basic Strategy

National Plan for Adaptation to the Impacts of Climate Change, Cabinet Decision on 27 November 2015

• Observation and Monitoring, Research and Studies

Enhancement of observation systems (e.g. ground observation, ships, aviation, and satellites)

Advancement of modeling technologies and simulation technologies

• Sharing and providing information related to climate risk

e.g. Climate change adaptation information platform

Promotion of adaptation in region

e.g. Implementation of model projects that assist the formulation of adaptation plans in local governments; Development of obtained results to other local governments

International measures

Support for developing countries (e.g. assistance of climate change impact assessments and formulation of adaptation plans)

e.g. Contribution to human resource development through international networks such as the Asia Pacific Adaptation Network (APAN)

Sector Measures to be taken (1)

National Plan for Adaptation to the Impacts of Climate Change, Cabinet Decision on 27 November 2015

◆ Agriculture, Forests/Forestry, Fisheries

Impacts: e.g. Declining ratio of first- class rice due to high temperature ; Poor coloring of apples and other fruits

Adaptation: e.g. Development and diffusion of high-temperature-resistant varieties of rice; Switch to superior colored varieties of fruit

Water Environment / Water Resources

Impacts: e.g. Changes in water temperatures, water quality; Increases in drought due to increases in the number of rainless days and decrease in the total amount of snowfall

Adaptation : e.g. To promote measures to reduce the loads flowing into lakes and marshes ; To promote efforts to formulate drought response timelines

Natural Ecosystems

Impacts : e.g. Changes in vegetation distribution and expansion of wildlife distribution due to increase in temperature and shift in days of snow-melting earlier

Adaptation : e.g. To ascertain the changes in ecosystems and species by using monitoring ; To conserve and restore healthy ecosystems with high climate change resilience

Sector Measures to be taken (2)

National Plan for Adaptation to the Impacts of Climate Change, Cabinet Decision on 27 November 2015

Natural Disasters / Coastal Areas

OImpacts: e.g. Increasing frequency and intensity of water disasters, sediment-related disasters, and storm surge disasters due to increasing heavy rainfall and typhoons

Adaptation: e.g. Steady facility improvements and maintenance; Promotion of urban development with consideration of disaster risks; Formulation of hazard maps and evacuation plans

Human Health

OImpacts: e.g. Increases in heat stroke; Expansion of the suitable habitat for vectors of infectious diseases

Adaptation: e.g. Awareness raising regarding prevention and treatment

Industrial / Economic Activity

Impacts: e.g. Impacts on business production activities and leisure; Increasing insured losses

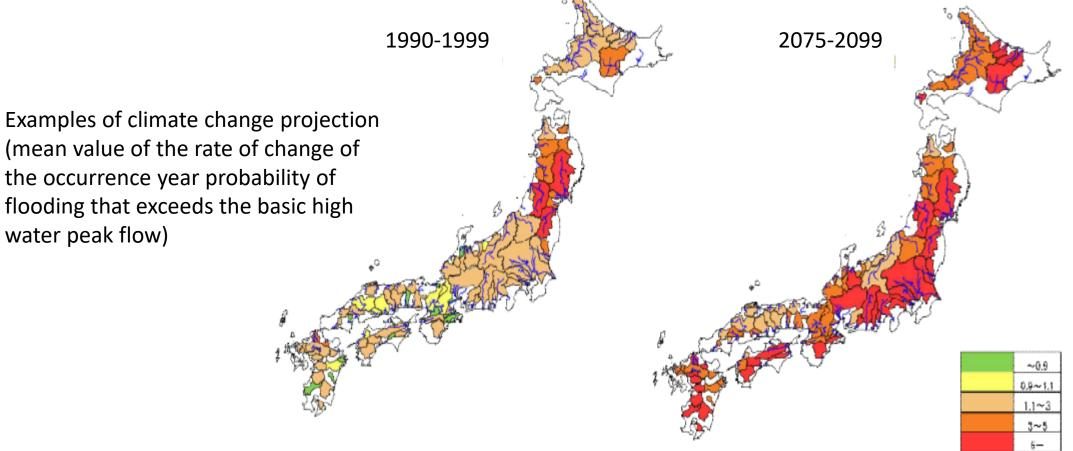
Adaptation: e.g. To promote efforts by businesses in collaboration between public and private sectors ; Development of adaptation technologies

Life of Citizenry and Urban Life

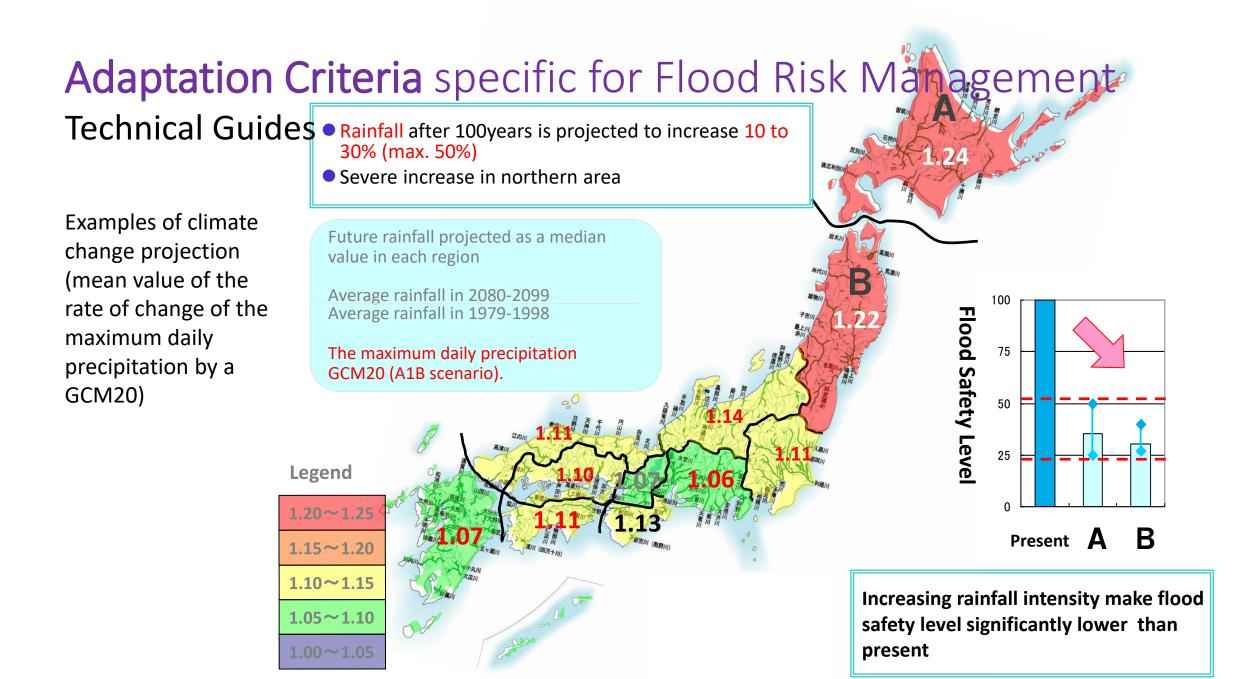
Impacts: e.g. Damage to infrastructure and critical services

Adaptation: e.g. To enhance disaster prevention functions of distribution/logistics, ports and harbors, railways, airports, roads, water supply infrastructure, waste treatment facilities, and traffic safety facilities

Adaptation Criteria specific for Flood Risk Management Technical Guides

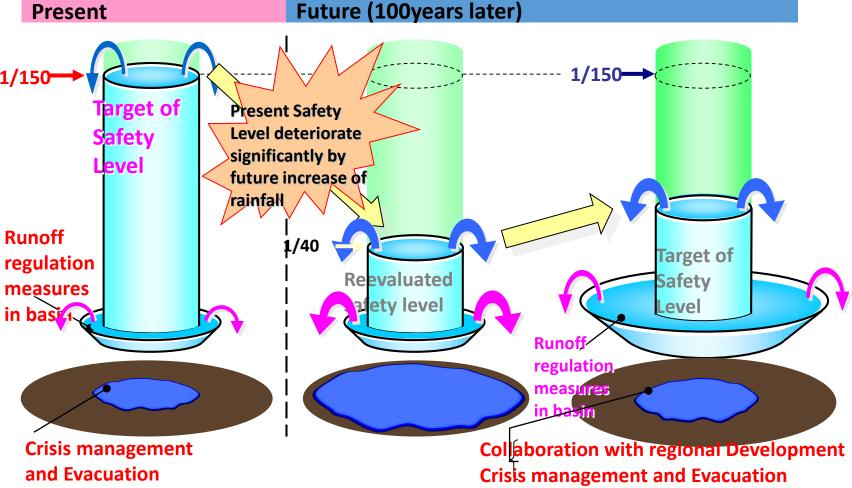


http://www.nilim.go.jp/lab/bcg/siryou/tnn/tnn0749pdf/



Adaptation Criteria specific for Flood Risk Management Technical Guides

Among others, the changing Safety Level regarding flood risks is the important factor that we need to assess and reflect to the concept of multilayered adaptation measures.



Thank you

Dr. Hitoshi BABA Ph.D. Environment and Resource Engineering Senior Advisor, Japan International Cooperation Agency email: Baba.Hitoshi@jica.go.jp